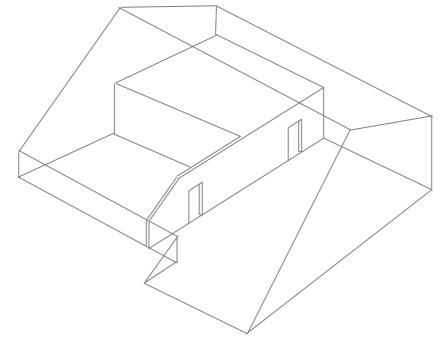


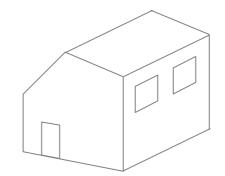
# Leica 3D Disto Relocation



# Relocation

- What is "Relocation?"
- When should I make a relocation?
- How is the workflow?
- How do I get the best results?
- What if I forgot to "Secure Location?" Are there alternatives?

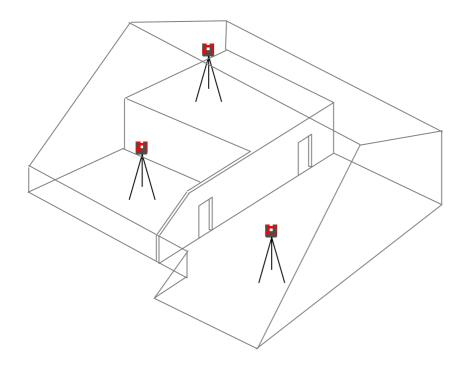







#### **Standpunktwechsel** What is "Relocation"?

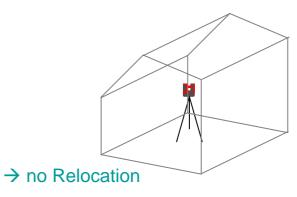
Relocation is a tool that allows to change the position of the 3D Disto in a measurement.

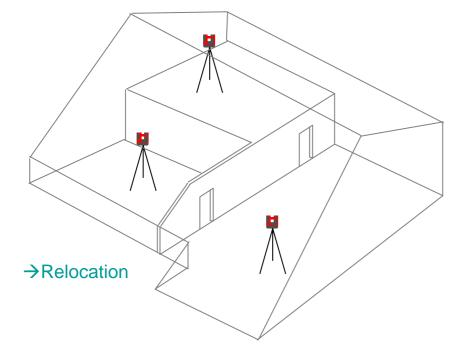




## **Relocation** When should I make a relocation?

A Relocation is necessary if the measurement can not be done from one position:

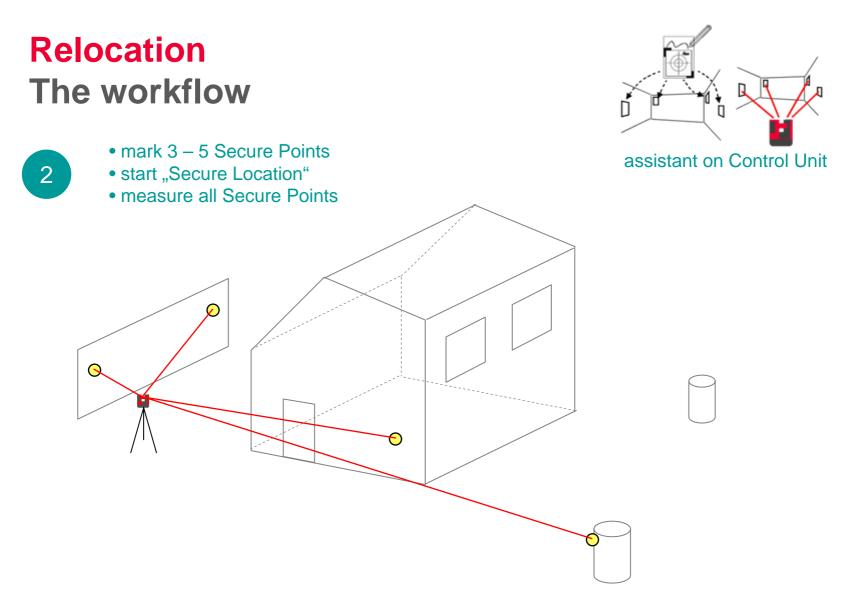




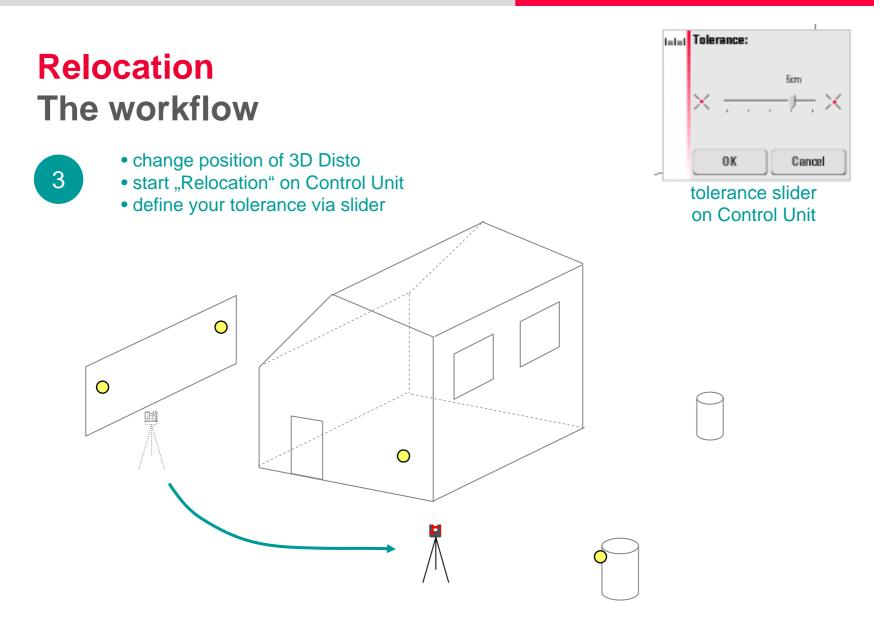
Relocation
when it has to be right

1 find a good position for the 3D Disto and measure all you need



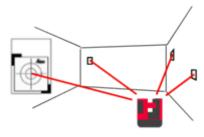




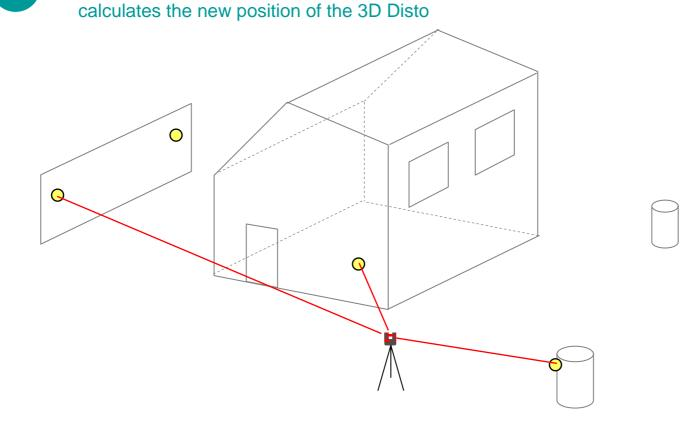




4



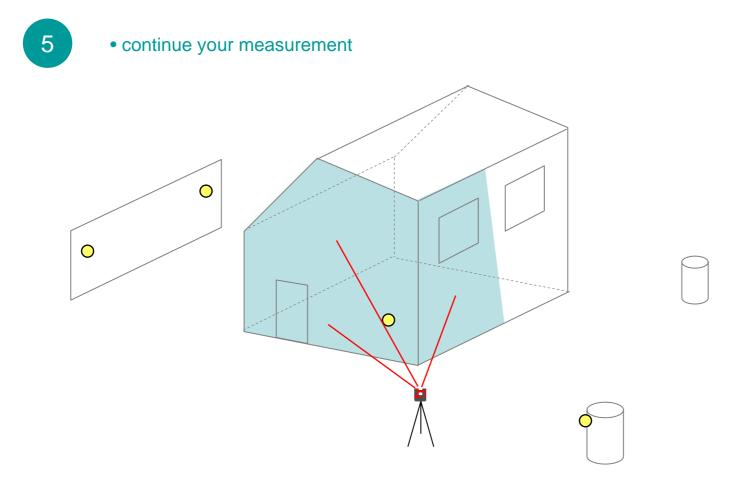
#### assistant on Control Unit



measure at least 3 of the Secure Points

• "Relocation successful."  $\rightarrow$  the Control Unit



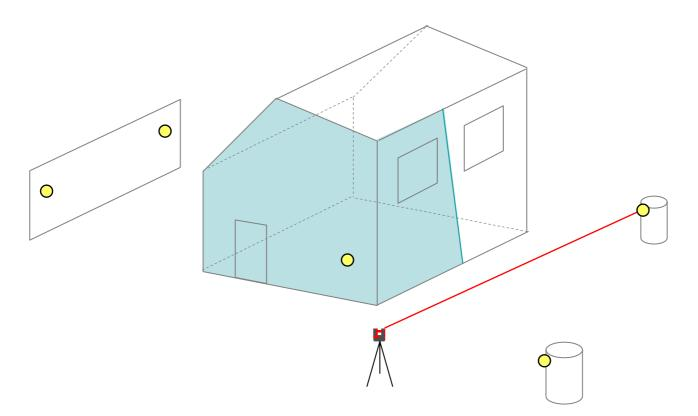




6

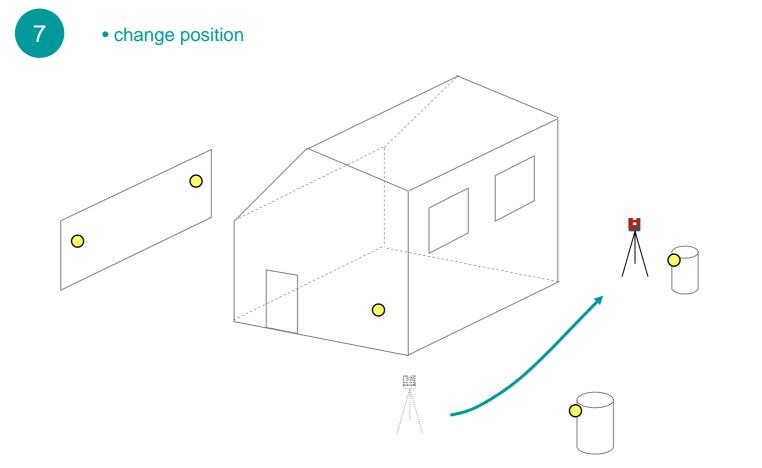
repeat all to change the position again:

• execute "Secure Location"

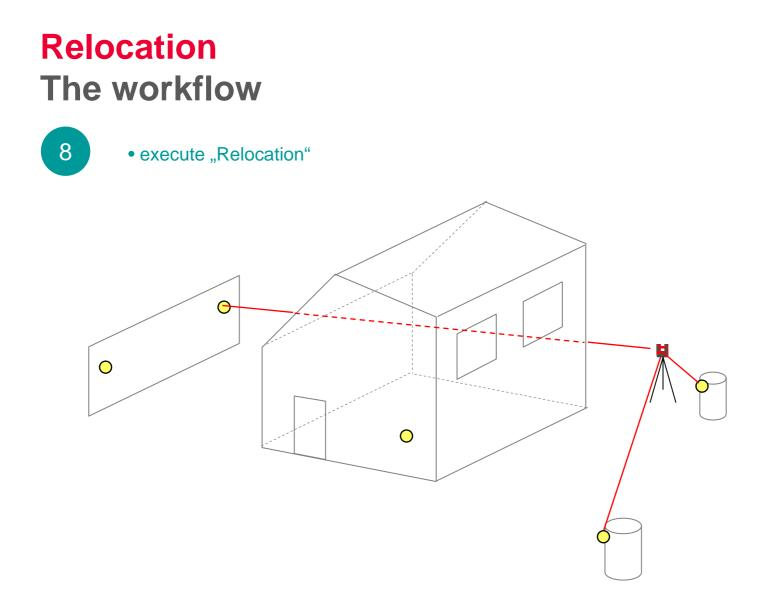




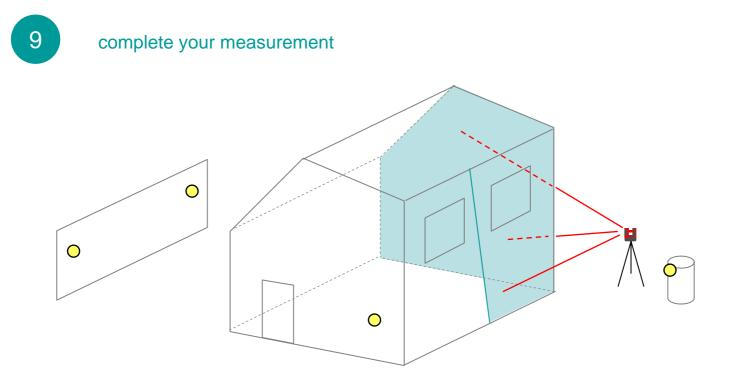






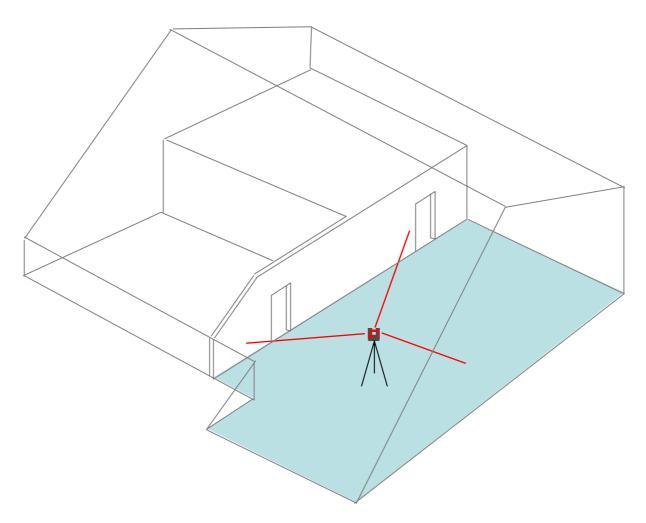




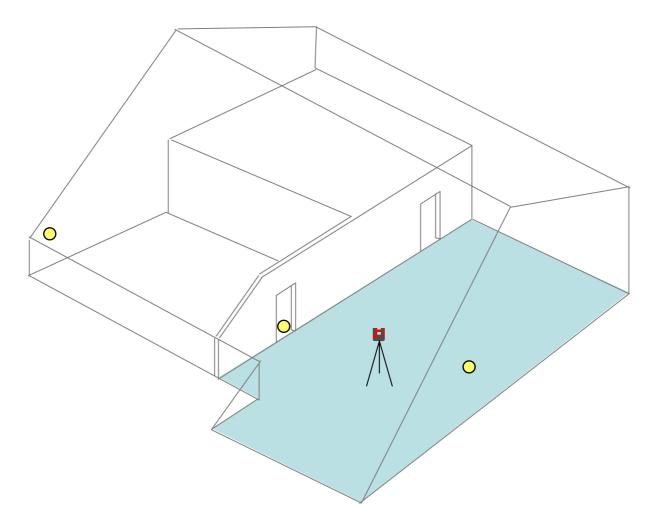










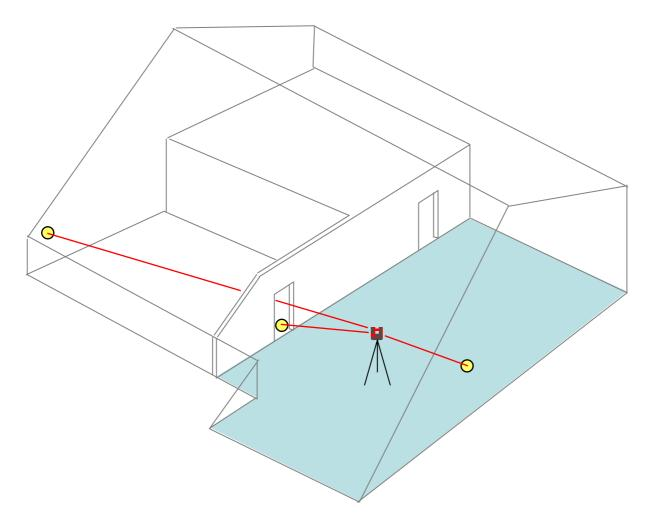




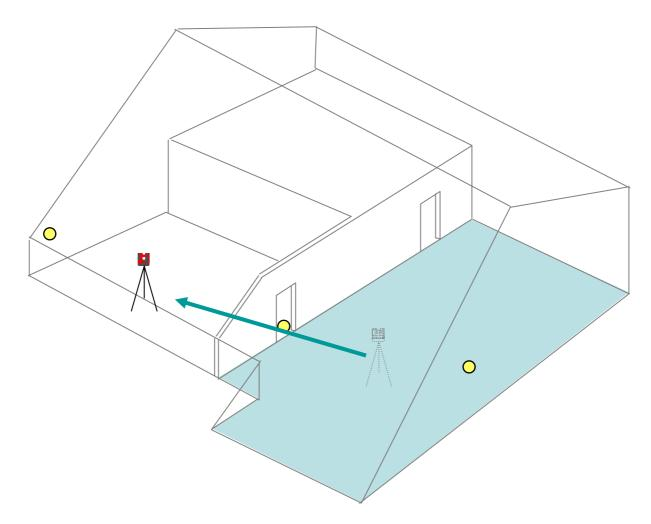
- when it has to be **right** 

2







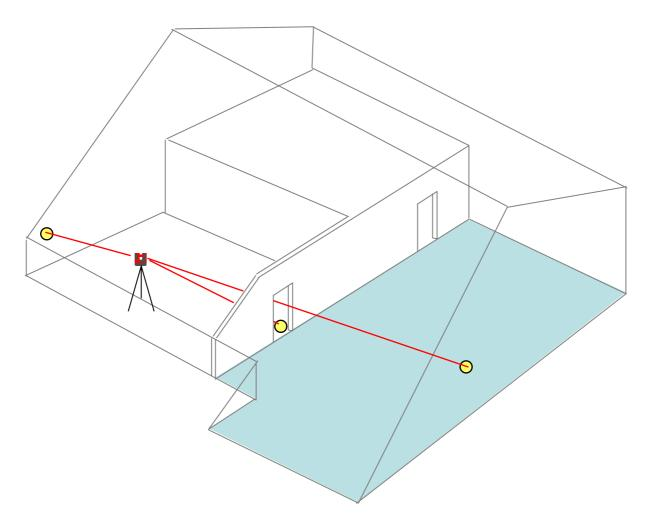




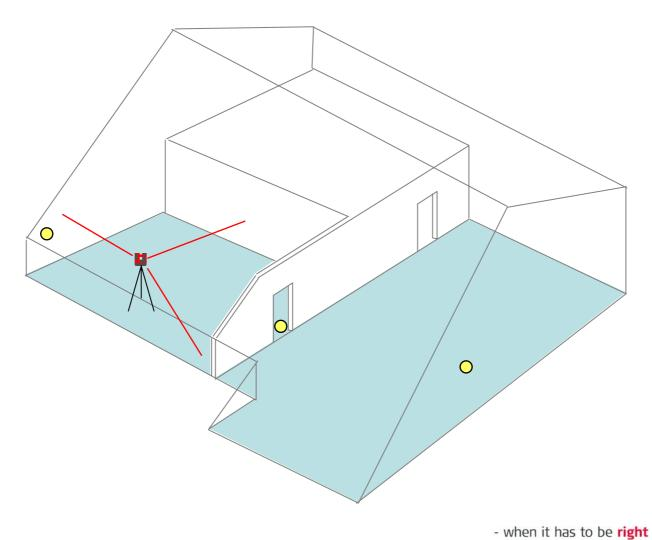
- when it has to be **right** 

4



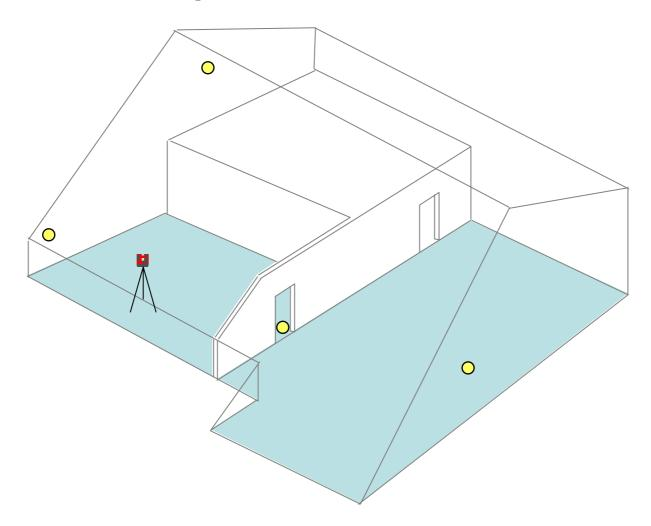








6



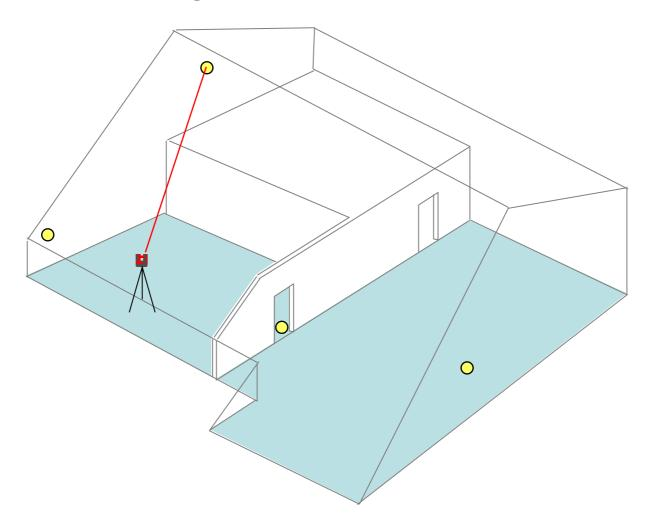


7

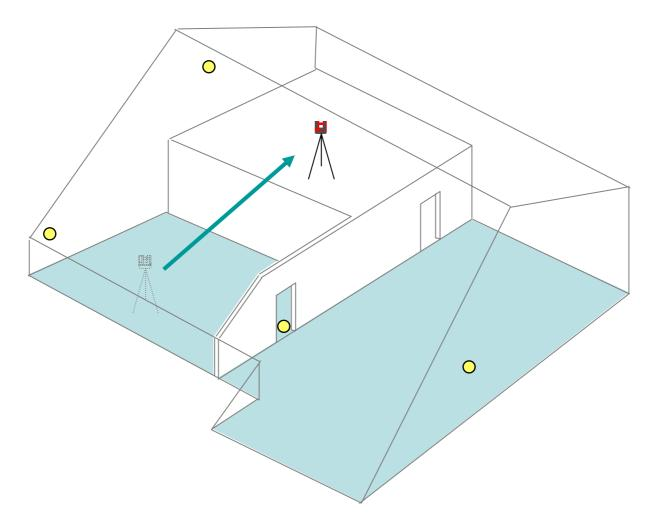


8

#### **Relocation** An indoor example





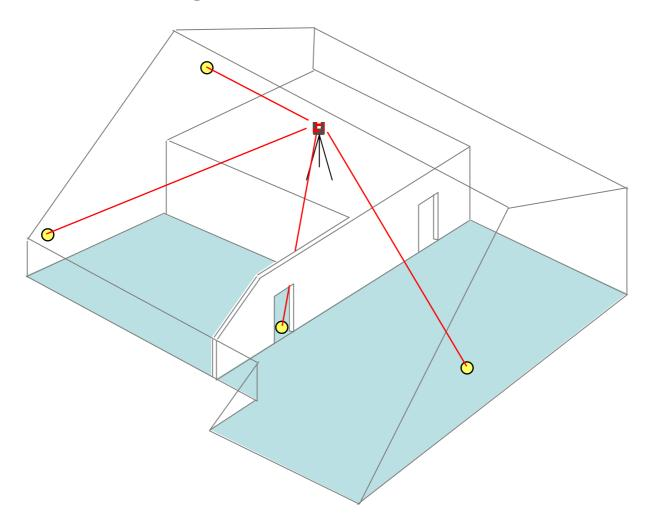




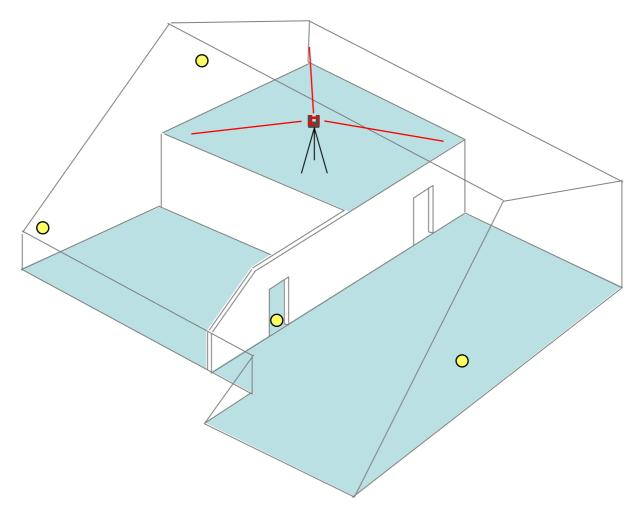
- when it has to be **right** 

9







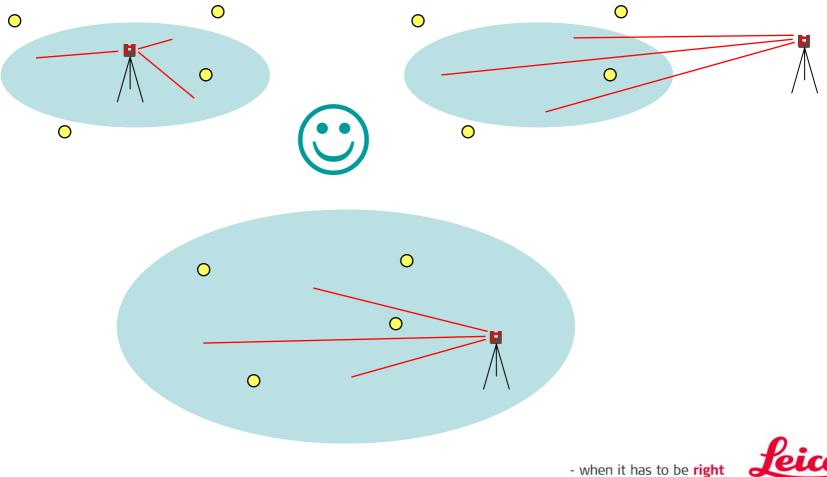






# **Relocation** Important rules for best results

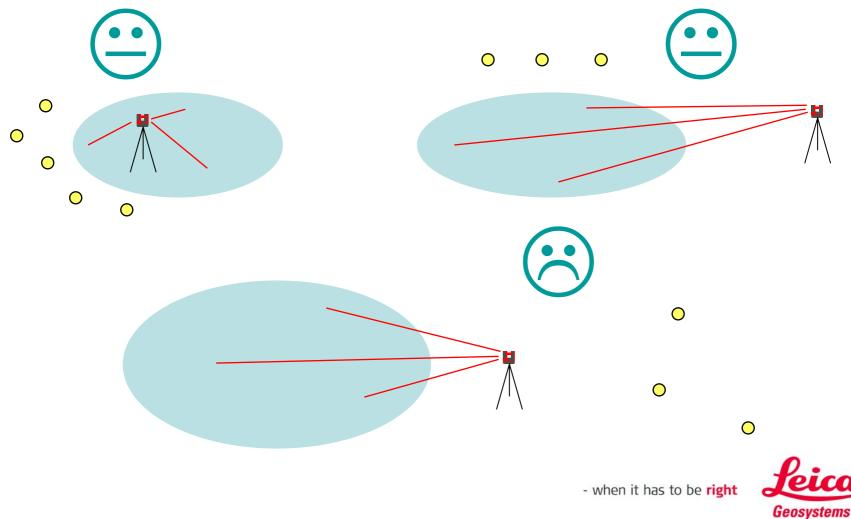
Secure Points should be around the object you measure



**Leica** Geosystems

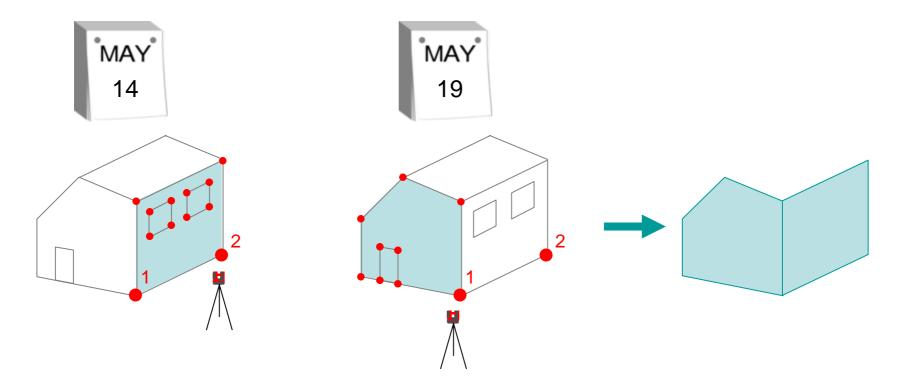
# **Relocation** Important rules for best results

Secure Points should be around the object you measure



## **Relocation** What if I forgot to "Secure Location"?

 $\rightarrow$  to fit your measurement to an old measurement, start your new measurement with the same first two points like the old measurement





#### **myworld** Further tutorials for download

If you register at myWorld@Leica Geosystems you will have access to a wide range of services, information and training material:

- warranty extension
- tutorials
- software updates
- support
- manuals
- • •
- • •



